

## ROAD CLOSURES

LOCATION	TIME	DETAILS
FRIDAY 14 JUNE		
Esplanade Spence St - Aplin St	4:00am Fri 14 Jun - 12:30pm Mon 17 Jun	Full closure No parking
SATURDAY 15 JUNE		
Esplanade Aplin St - Minnie St	6:30am - 10:00am	Full closure
SUNDAY 16 JUNE		
Esplanade Aplin St - Upward St	7:00am Sun 16 Jun - 1:30am Mon 17 Jun	Full closure
Esplanade Upward St - Lily St	7:00am - 7:00pm	Northbound traffic permitted only
Lily St Esplanade - Lake St	7:00am - 7:00pm	Westbound traffic permitted only
Lake Street Lily St - Airport Ave	7:00am - 7:00pm	Northbound traffic permitted only
Airport Avenue Captain Cook Highway - Lake St	4:00am - 7:00pm	Changed traffic conditions - delays expected
Captain Cook Highway Airport Ave to Yorkeys Knob Rd	4:00am - 8:00pm	Changed traffic conditions - delays expected
Yorkeys Knob Road Dunne Rd to CCHWY	4:00am - 7:30pm	Changed traffic conditions - delays expected
Smithfield Village Dr McGregor Rd to Reed Rd	4:00am - 7:30pm	Northbound traffic permitted only
Reed Rd Smithfield Village Dr to Johanna Rd	4:00am - 7:30pm	Westbound traffic permitted only
Captain Cook Highway Reed Rd to Veivers Rd	4:00am - 7:30pm	Changed traffic conditions - delays expected
Captain Cook Highway Veivers Rd to Beor St	5:30am - 5:30pm	Full closure







## RUNNERS ON PATHWAYS

LOCATION	TIME	DETAILS
FRIDAY 14 JUNE		
Esplanade to Smith St Fun Ship Playground	7:35am - 8:35am	COUCH Charity Fun Run Course
SATURDAY 15 JUNE		
Esplanade Plaza to Salt House	8:00am - 9:30am	IRONKIDS Course
SUNDAY 16 JUNE		
Airport Ave, Esplanade, Cairns Pier, Ports North	9:00am Sun 16 Jun- 1:00am Mon 17 Jun	IRONMAN Run Course

## CAR PARK CLOSURES

LOCATION	TIME	DETAILS
THURSDAY 6 JUNE		
Lagoon car park	4:00am Thur 6 Jun	30% closure
MONDAY 10 JUNE		
Lagoon car park	12:30am Mon 10 Jun - 5:00pm Thur 20 Jun	Full Closure  EV charger will remain available until 4am Fri 14 Jun and reopened at 4am Mon 17 Jun  Please seek alternative options
THURSDAY 13 JUNE		
Esplanade Spence St to Shields St	4:00am Thur 13 Jun - 12:30pm Mon 17 Jun	No parking available
FRIDAY 14 JUNE		
Pier Point Rd (Bus Zone 9-12)	4:00am Fri 14 Jun- 8:00am Mon 17 Jun	No parking available
SUNDAY 16 JUNE		
Esplanade Aplin St to Airport Ave	5:00am Sun 16 Jun - 2:00am Mon 17 Jun	No parking available
Esplanade Cairns Hospital	5:00am Sun 16 Jun - 2:00am Mon 17 Jun	No street parking available on Esplanade

## PARKING AND TRANSPORT OPTIONS

-  Lake Street multi-storey car park
-  Trinity Wharf Parking, Wharf St
-  Secure Parking, Grafton St
-  The Pier Shopping Mall, Pier Point Road
-  Sunbus operating during event, changes to some routes
-  Event Shuttle operating between Reef Fleet Terminal and Palm Cove - bookings required



## PUBLIC EVENT NOTICE CHANGED TRAFFIC CONDITIONS

Thursday 6 June - Thursday 20 June 2024  
RACE DAY: Sunday 16 June 2024

### Cairns City

Please read this **IMPORTANT** information  
outlining these changed traffic conditions and  
how residents are able to travel during the event

Please see inside for timetable and detour maps

For more information visit  
[www.ironman.com/im-cairns](http://www.ironman.com/im-cairns)  
[www.ironman.com/im70.3-cairns](http://www.ironman.com/im70.3-cairns)  
or PH: 1300 761 384



## PARKING AND EVENT CLEARWAYS

Special Event Clearways will be enforced in areas that will host the events between Friday 14 June to Monday 17 June. Please check signs before parking as vehicles will be towed and fines may apply.

## YURIKA EV CHARGER

Please note the EV Charger located within the Lagoon Car Park will be unavailable between 4am Friday 14 June to 4am Monday 17 June. Please seek alternative options.

## CAIRNS AIRPORT

If you are catching a flight on Sunday 16 June, please give yourself additional time to get to the airport between the hours of 8:30am - 6:30pm.

## HOW WILL THE EVENT AFFECT YOU?

As the use of public roads is required, changed traffic conditions and clearways must be enforced to ensure the safety of participants and volunteers.

Under changed traffic conditions, access to the Cairns Airport, Cairns Beaches, Smithfield, and the Northern Beaches will remain at all times.

When planning your travel arrangements please ensure you leave plenty of time as traffic delays may occur.

## ESPLANADE PEDESTRIAN PATHS

The paths along Cairns Esplanade & Ports North Marina will form part of the run course for all of the Cairns Airport IRONMAN events.

Event organisers have maintained access to the area for the general public at all times. Please be mindful and aware of event participants.

## SUNBUS

Sunday 16 June, there may be some delays to bus services. Some bus stops may need to be relocated; advice will be posted on these stops as to where pickups will occur on this day.

For more information visit [www.sunbus.com.au](http://www.sunbus.com.au) or phone (07) 4057 7411.



Traffic conditions subject to change. For further information contact: 1300 761 384

[www.ironman.com/im-cairns](http://www.ironman.com/im-cairns)  
[www.ironman.com/im70.3-cairns](http://www.ironman.com/im70.3-cairns)